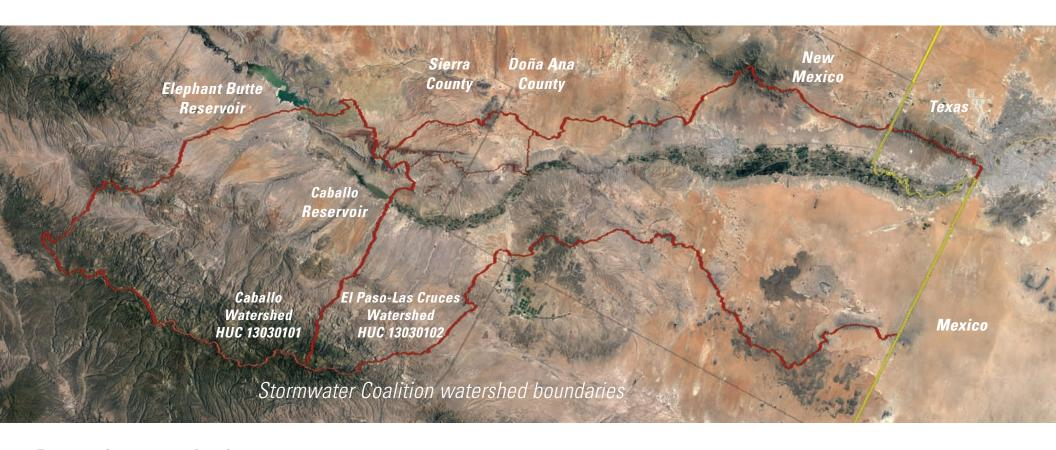
Stormwater Coalition August 20, 2020 meeting: Update on grants



Presentation prepared and presented by:



Connie Maxwell

NM WRRI grad. research assistant NMSU Ph.D. cand., water sci. & man. co-chair SCNMSMC watershed restoration working group alamosa@nmsu.edu, 575-740-1099 The South Central New Mexico Stormwater Management Coalition (Stormwater Coalition)









Reclamation: FY 2019 Cooperative Watershed Management Program (CWMP) Phase I Grant

Proposal title: The Stormwater Coalition of Southern New Mexico: Furthering Watershed Restoration Planning and Project Design for the Hatch and Mesilla Valley - "Keeping the water and the soil on the watershed"

Funding and schedule

- 2 year grant - \$100,000 (no more than \$50,000/year), no required match

Goals

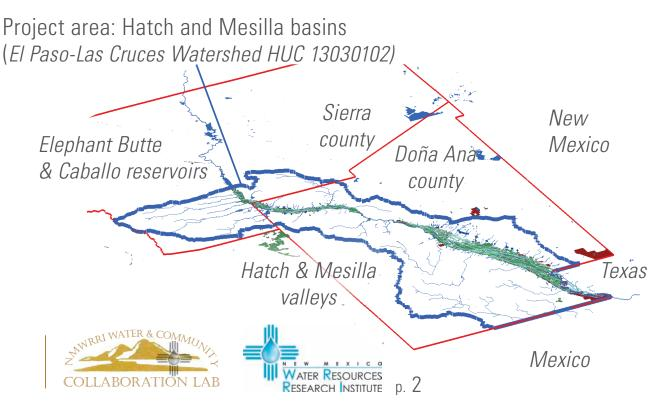
- Extend the group's organizational development, increase collaborator development and community outreach
- Develop a community-based comprehensive watershed plan, assemble a diverse technical and stakeholder task force to develop plans
- Prioritize project designs for the region

Project Management Team directing and coordinating the activities of the project

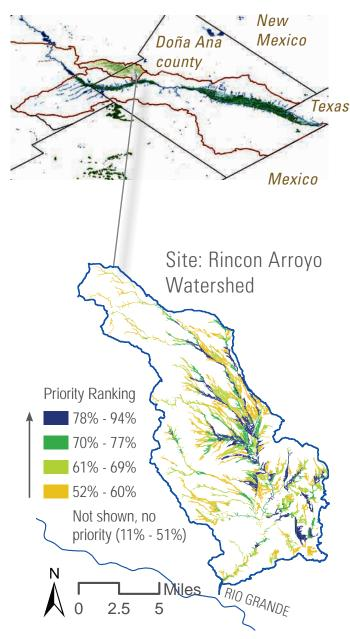
the Stormwater Coalition is
the recipient, with the Jornada
Resource Conservation &
Development Council as the
fiscal agent, the NM WRRI as
subrecipient and project manager,
the Doña Ana County Flood
Commission and the Elephant
Butte Irrigation District as core
team members, and the Alamosa
Land Institute as developing the
priority project designs

Status

 Agreement under review for proposed start date of September 1, 2020



within the Hatch and Mesilla watershed HUC 13030102



NRCS Watershed Protection and Flood Prevention Operations Program

Title: Rincon Arroyo Watershed Stabilization Project

- Approval for the first Planning/NEPA phase

Funding and schedule

- Planning phase year grant - \$450,000 to NRCS consultant for planning, NRCS hopes will be completed in less than 2 years

Approach

- This phase aims to create a watershed plan to address the root cause of flooding, vegetation loss in the uplands that scour soils and transport sediment, which in turn clogs downstream riparian areas and over 19 miles of agricultural infrastructure, and overwhelms downstream flood control infrastructure.
- Our team has emphasized small-scale flood control measures due to the Rincon Arroyo watershed not being optimal for watershed is not ideal for a dam and issues that all sizes of dams in this region fill quickly with sediment due to the root watershed issues (as quickly as one flood event)

Team

- Sponsor: Doña Ana County, led by the Doña Ana County Flood Commission
- Partners (agreements to be finalized): BLM, EBID, NM WRRI, and the Caballo Soil and Water Conservation District

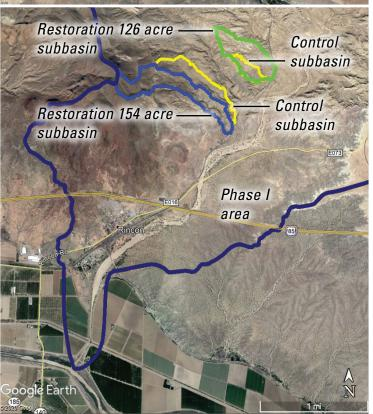
Status

- Kick-off meeting expected by end of September or beginning of October, with partnership agreements planned to be completed by then









NMED Watershed Implementation grant, Clean Water Act Section 319 funds

Title: Rincon Subbasins 319 Project

- Proposal title: Rincon Arroyo Watershed Stabilization Project to Reduce E. coli loading to the Rio Grande
- Grant requires that a Watershed-Based Plan (WBP) be complete, which Paso del Norte Watershed Council completed with many of the key team members in 2014

Funding and schedule

- 3 year grant - \$397,052 from NMED, with \$264,701 match

Description

- The approach is to implement a watershed restoration plan with the primary objective to reduce sediment transport including E. coli to the impaired reach of the Rio Grande through small-scale, low impact restoration practices
- An additional benefit of the project is that it will also inform future project proposals within the larger Rincon Arroyo Watershed

Team

 New Mexico Water Resources Research Institute is the recipient and project lead, with the Doña Ana County Flood Commission as the long-term manager of the project and member of the steering committee, along with the Elephant Butte Irrigation District, BLM, and the Caballo Soil and Water Conservation District, and project experts as key persons

Status

- Agreement under review (approved by NMED Abe Franklin) for start in near future, BLM has sought funding from NMACD for archaeological surveys





Reclamation: Drought Response Program

Proposal title: EBID Drought Resiliency Priority Projects: Watershed-scale Stormwater Monitoring and Capture

Funding and schedule

- 2 year project - up to \$300k max Reclamation funding, match 50% of total project cost required

Goals propose to address programs tasks of:

- increasing the reliability of water supplies through infrastructure improvements (through stormwater capture and aquifer recharge)
 - Monitoring: Haynor Bridge Metering Cable, radar water level sensors in the Placitas, Rincon, and Picacho arroyos, and 16 rain gauges in Picacho and Garfield watersheds
 - Capture: Automated turnouts at Selden, Doña Ana Dam, Eastside, Westside drains
- improving water management through decision support tools, modeling, and measurement (to evaluate and implement stormwater harvesting mitigation strategies)

Team

 EBID recipient and project lead, with NM WRRI developing the overall decision support tool

Status

 agreement under review for a start in the near future

